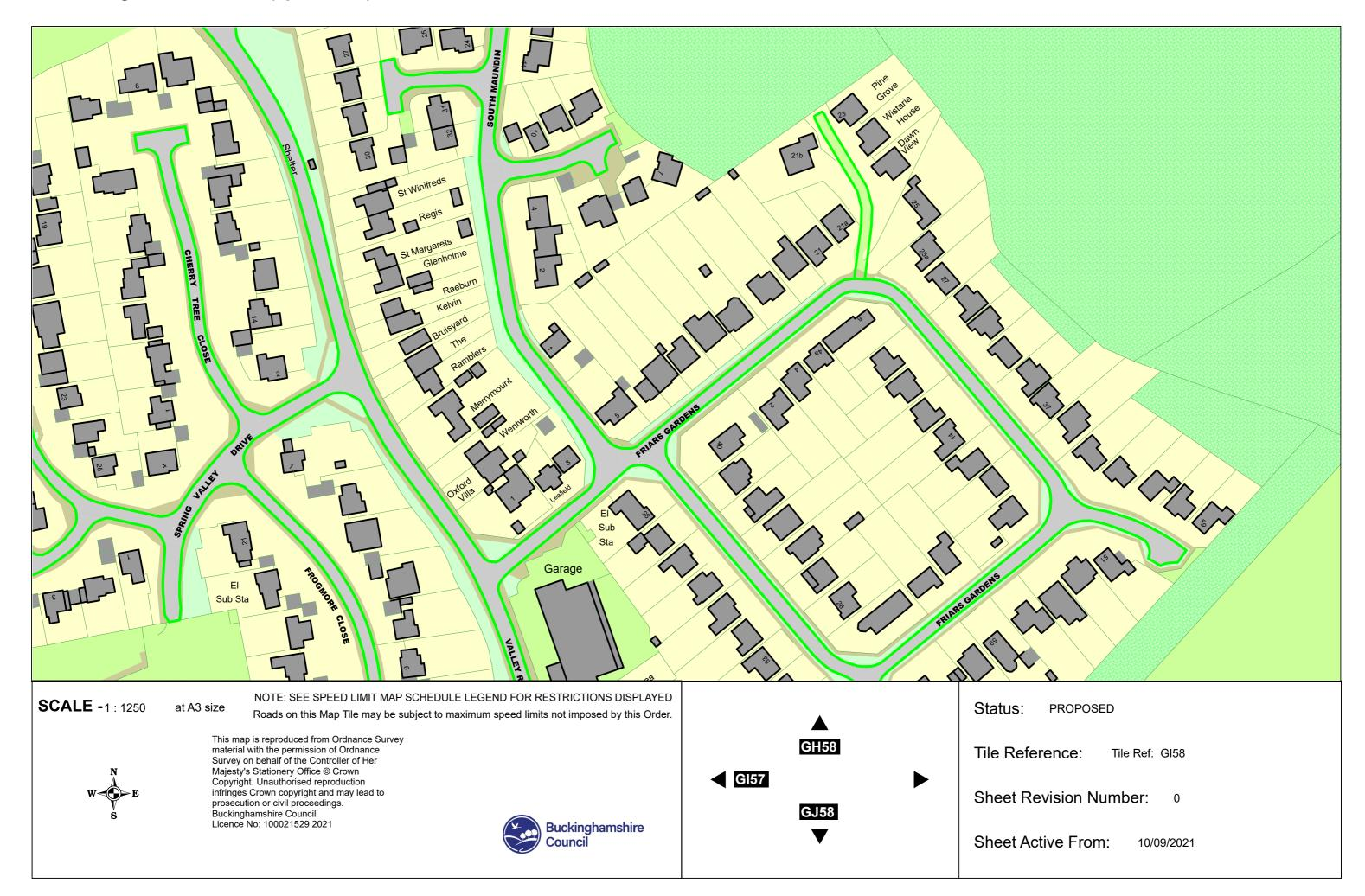


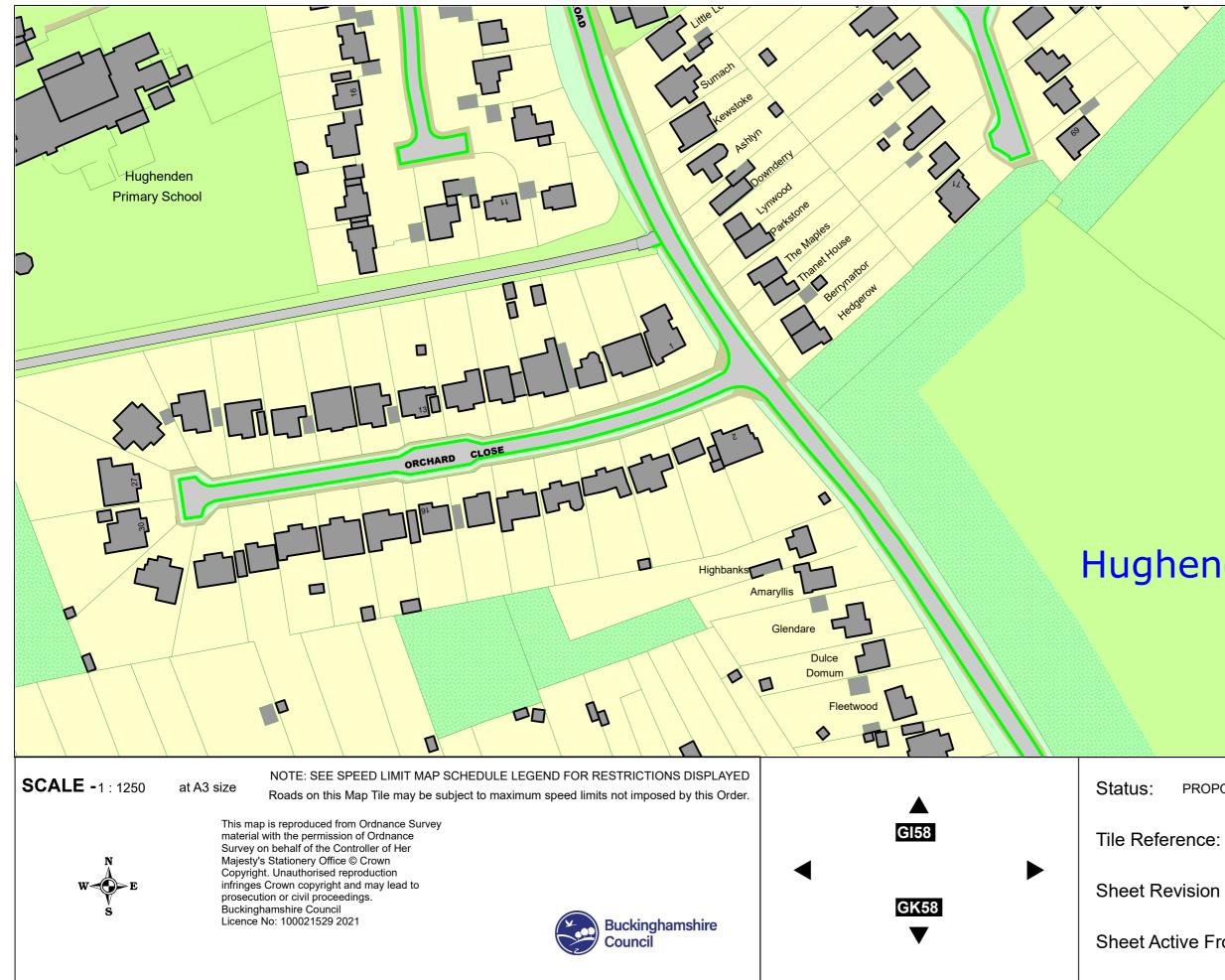
PROPOSED

Tile Ref: GI57

Sheet Revision Number: 0

Sheet Active From: 10/09/2021





Hughenden Valley

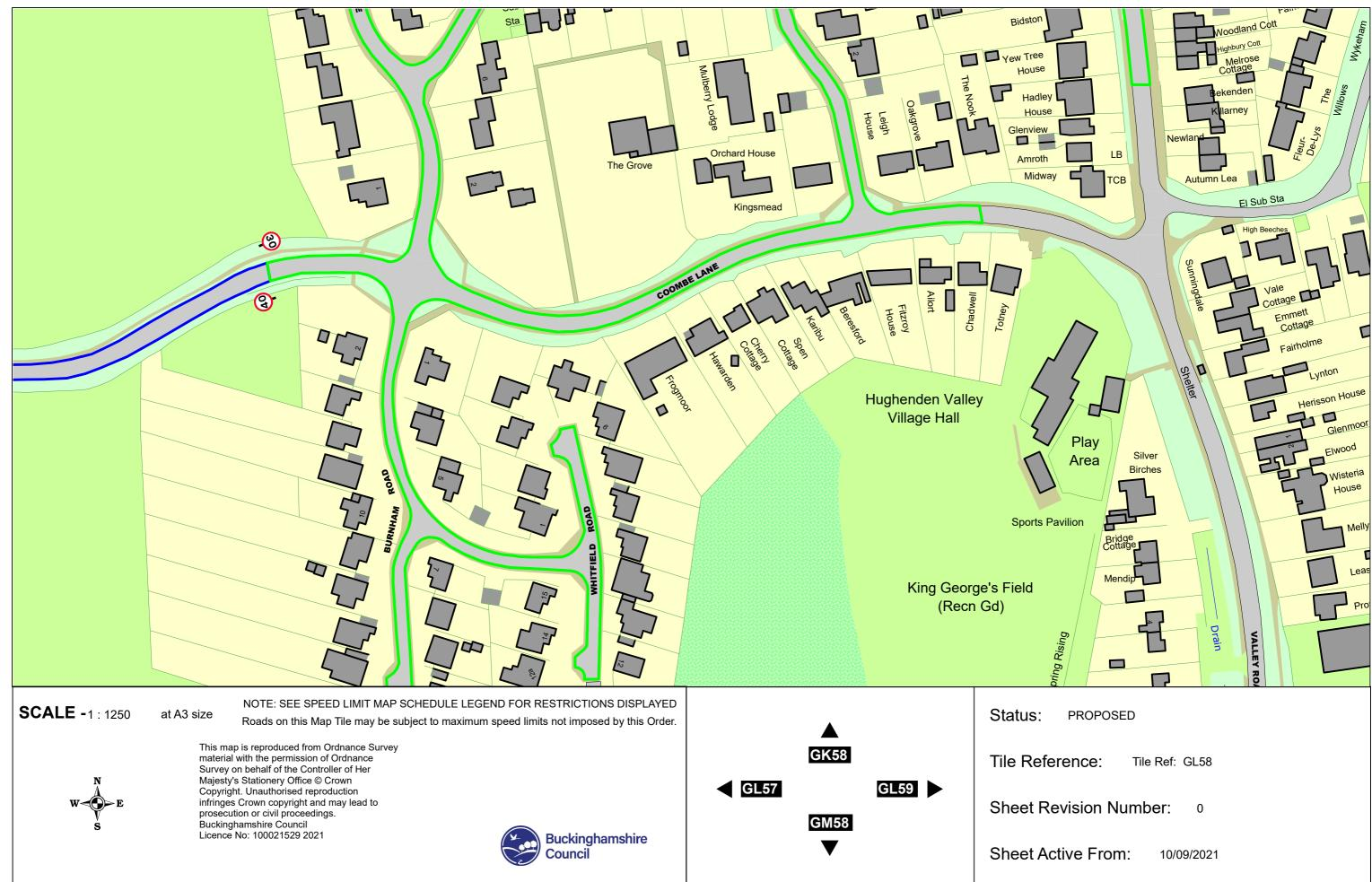
PROPOSED

Tile Ref: GJ58

Sheet Revision Number: 0

Sheet Active From: 10/09/2021









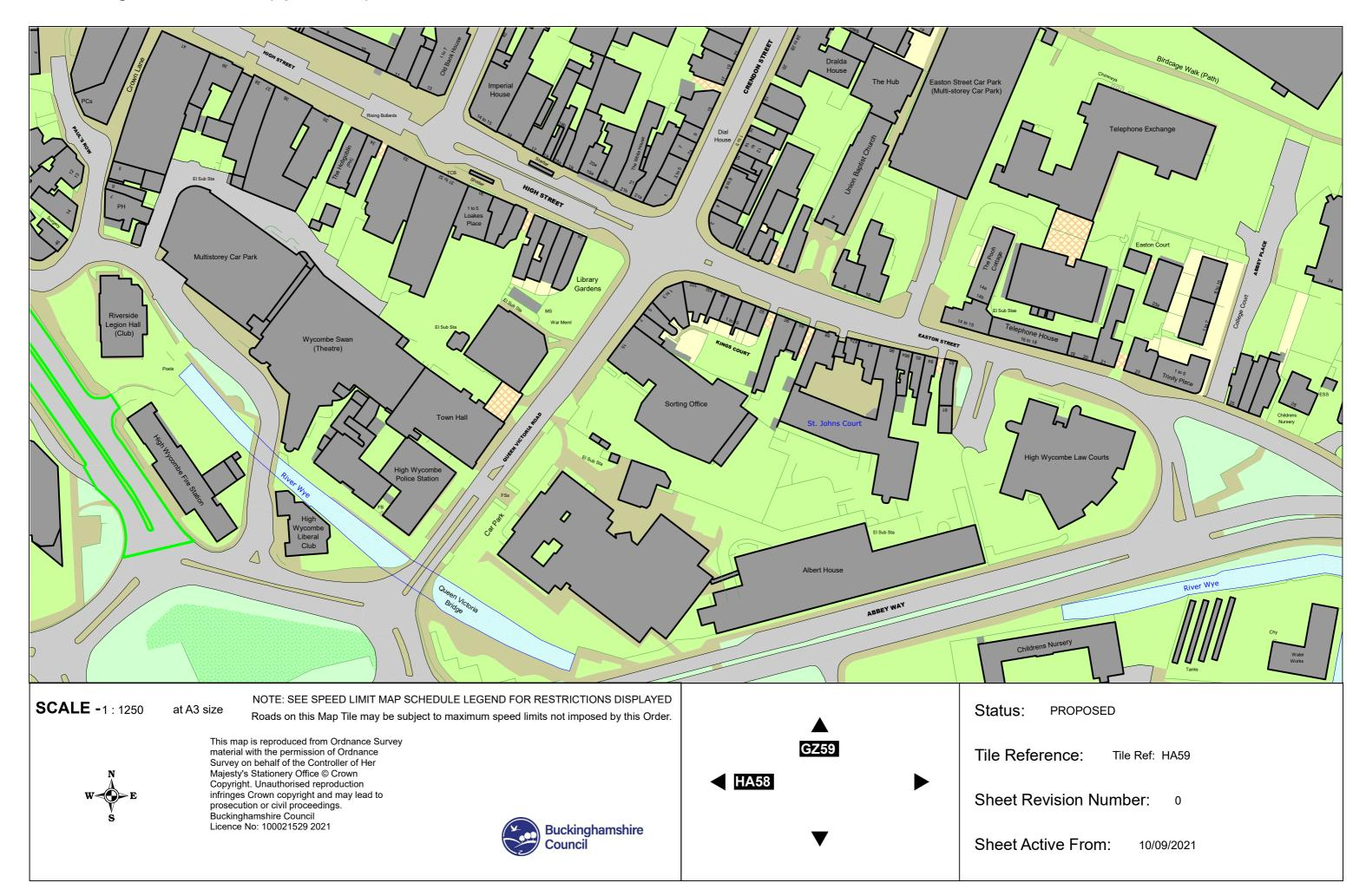
▼

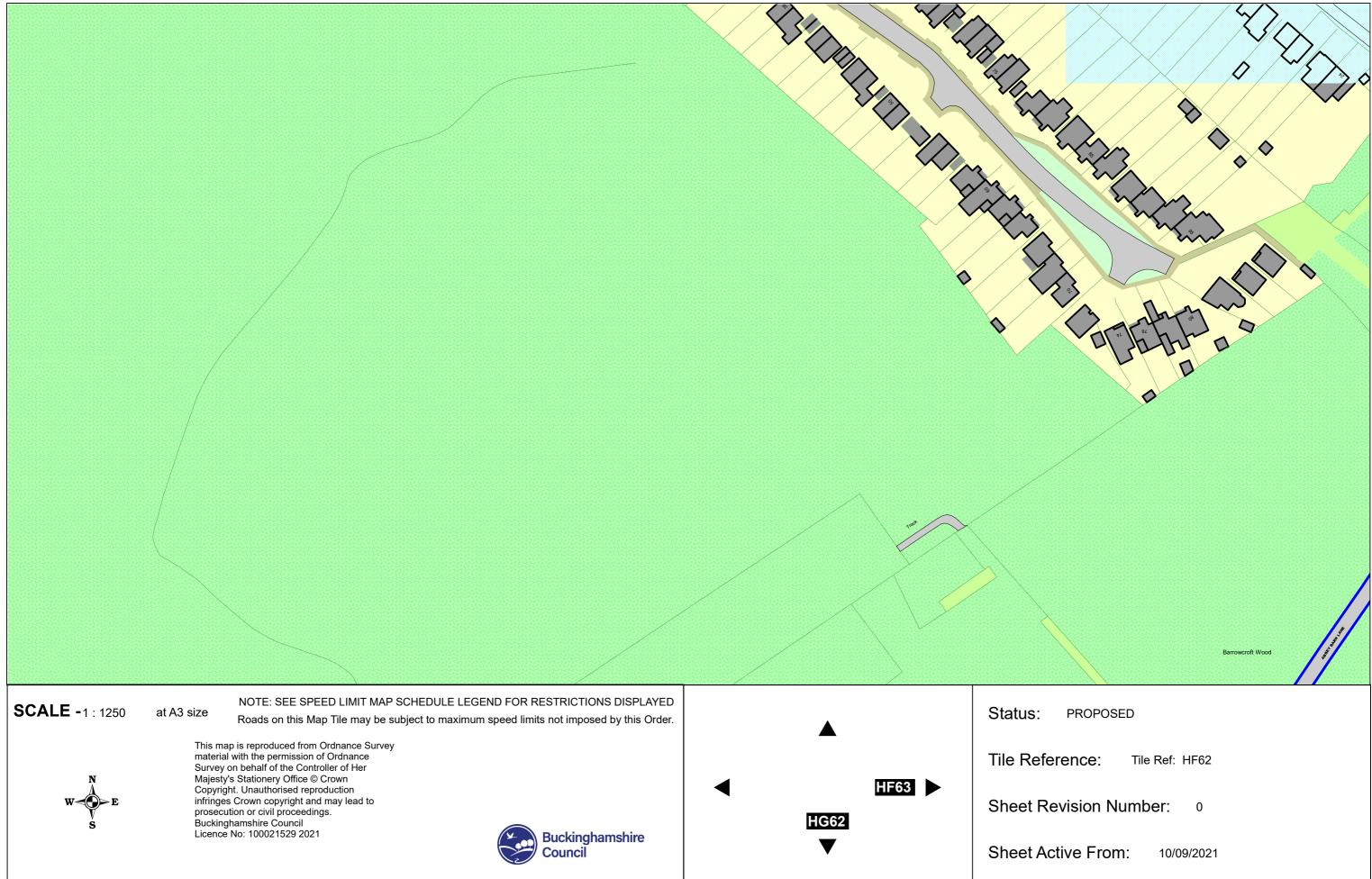
Buckinghamshire

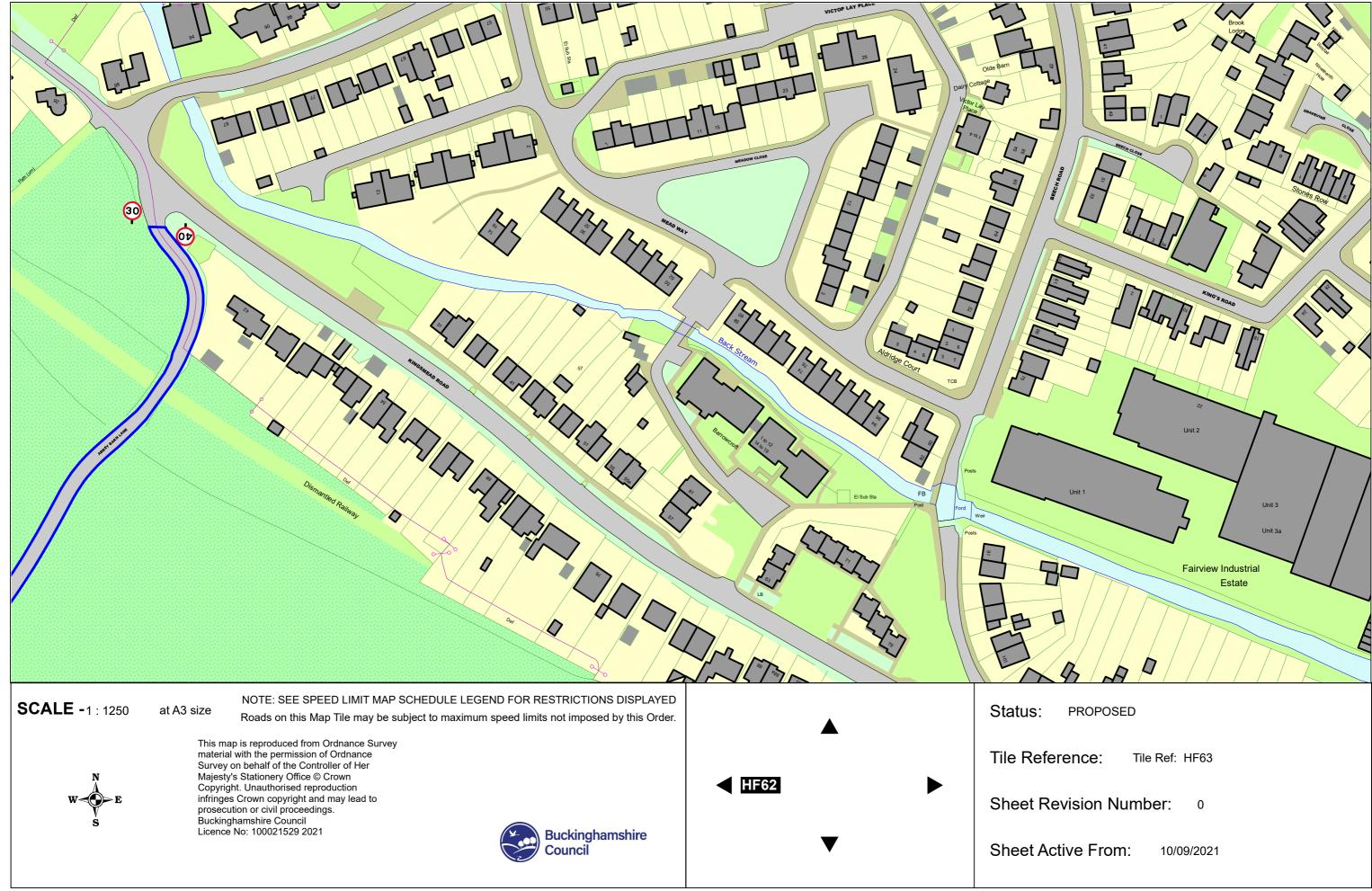
Council

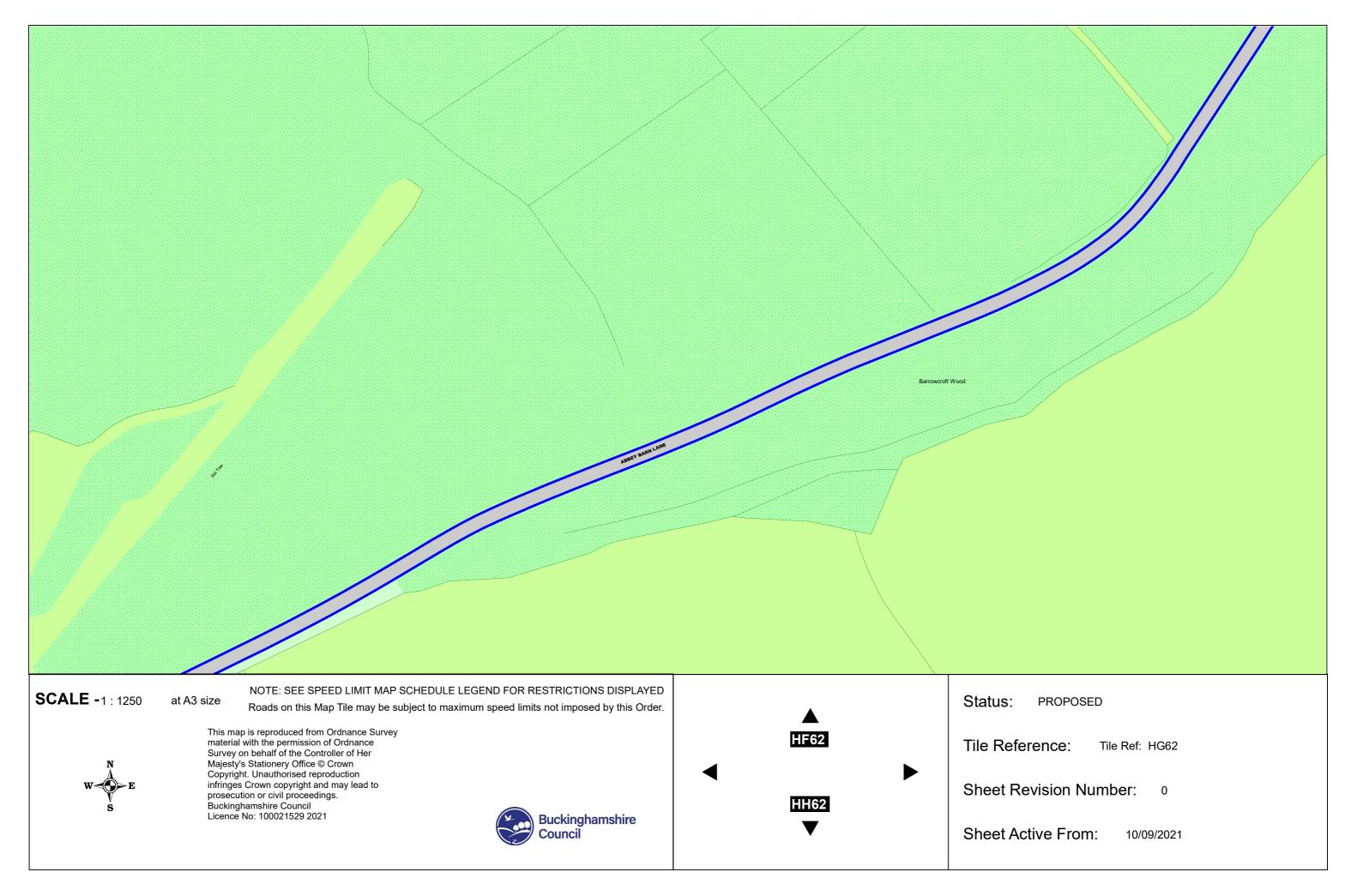
Sheet Active From: 10/09/2021

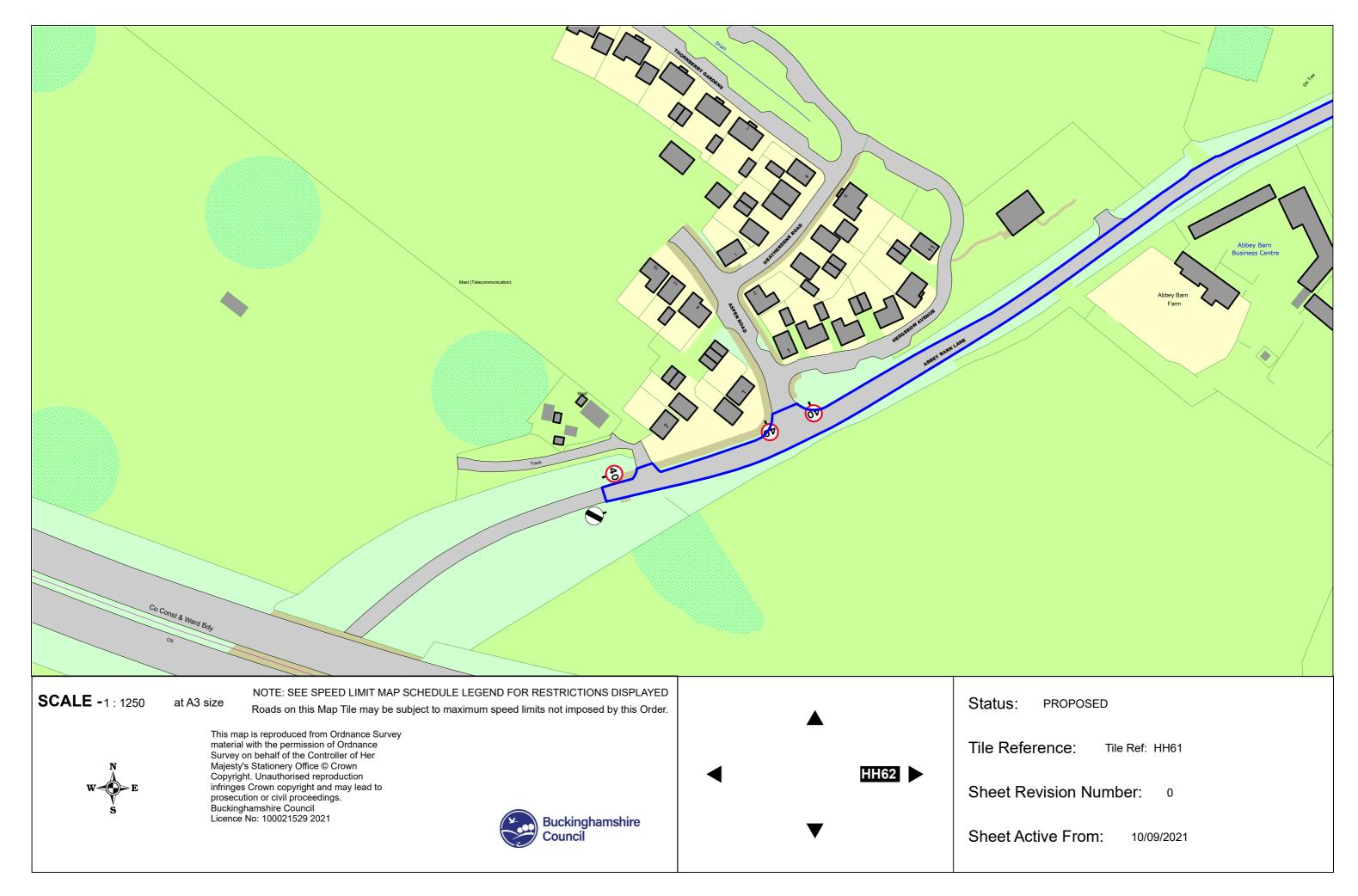


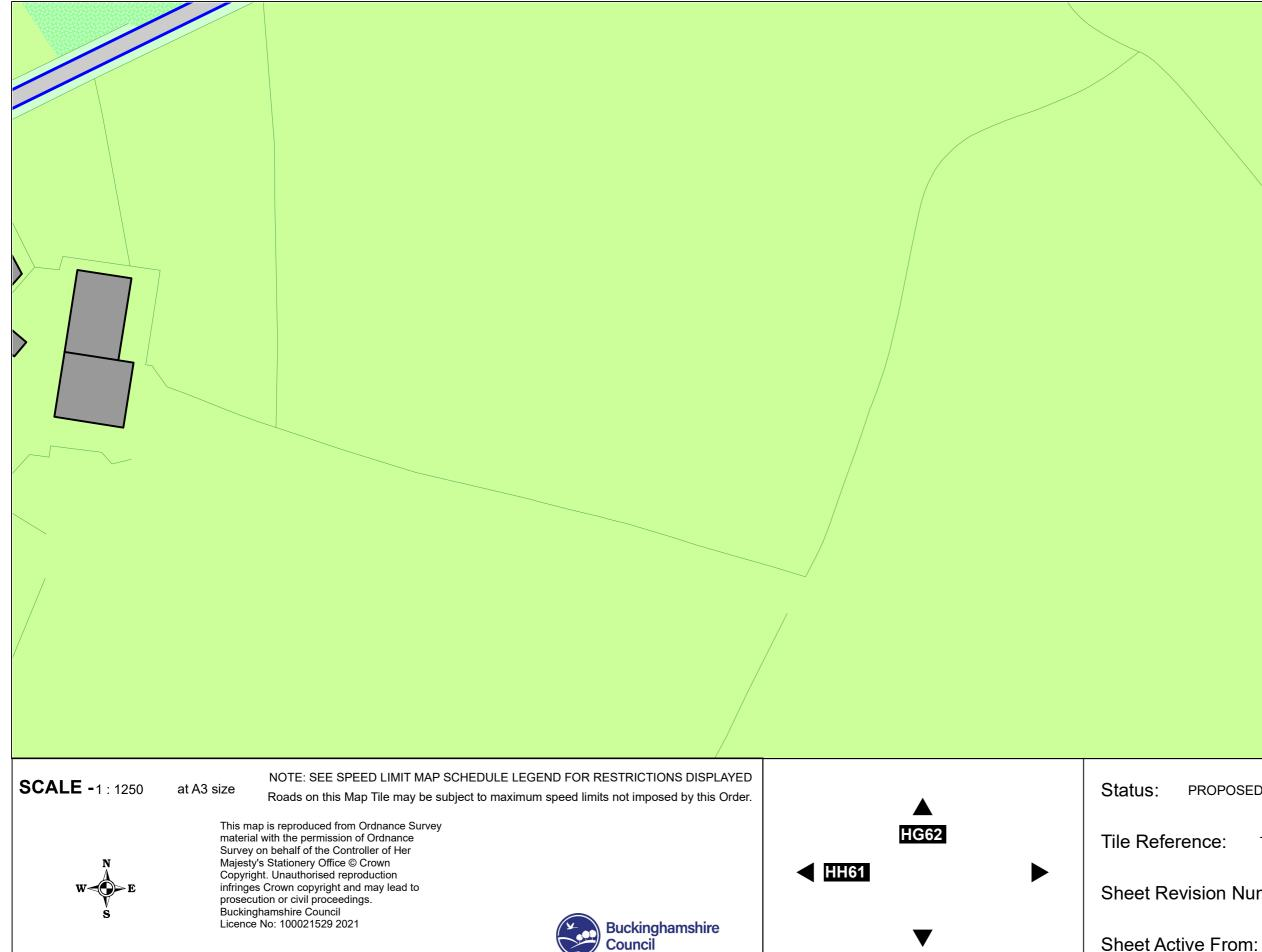










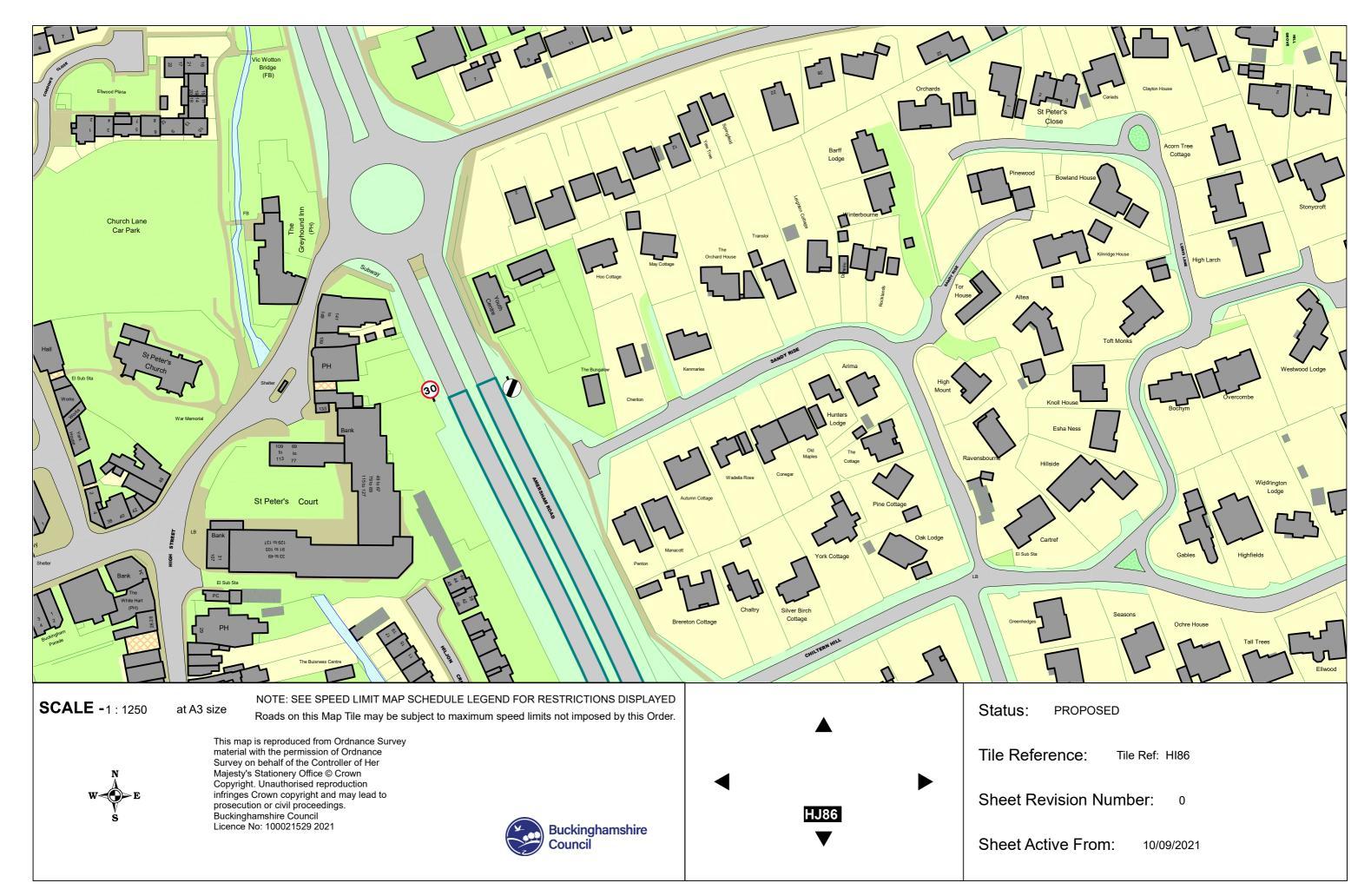


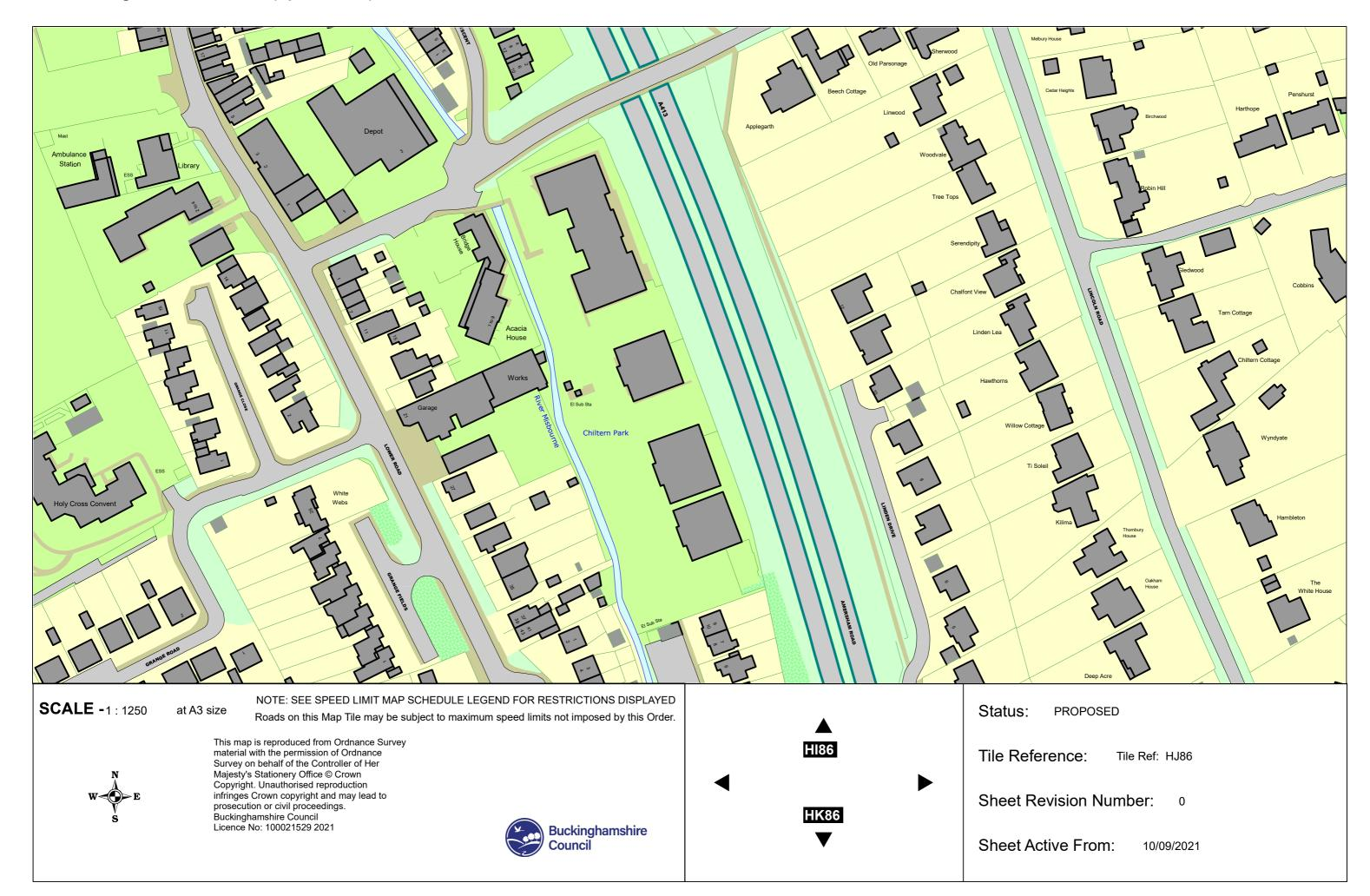
PROPOSED

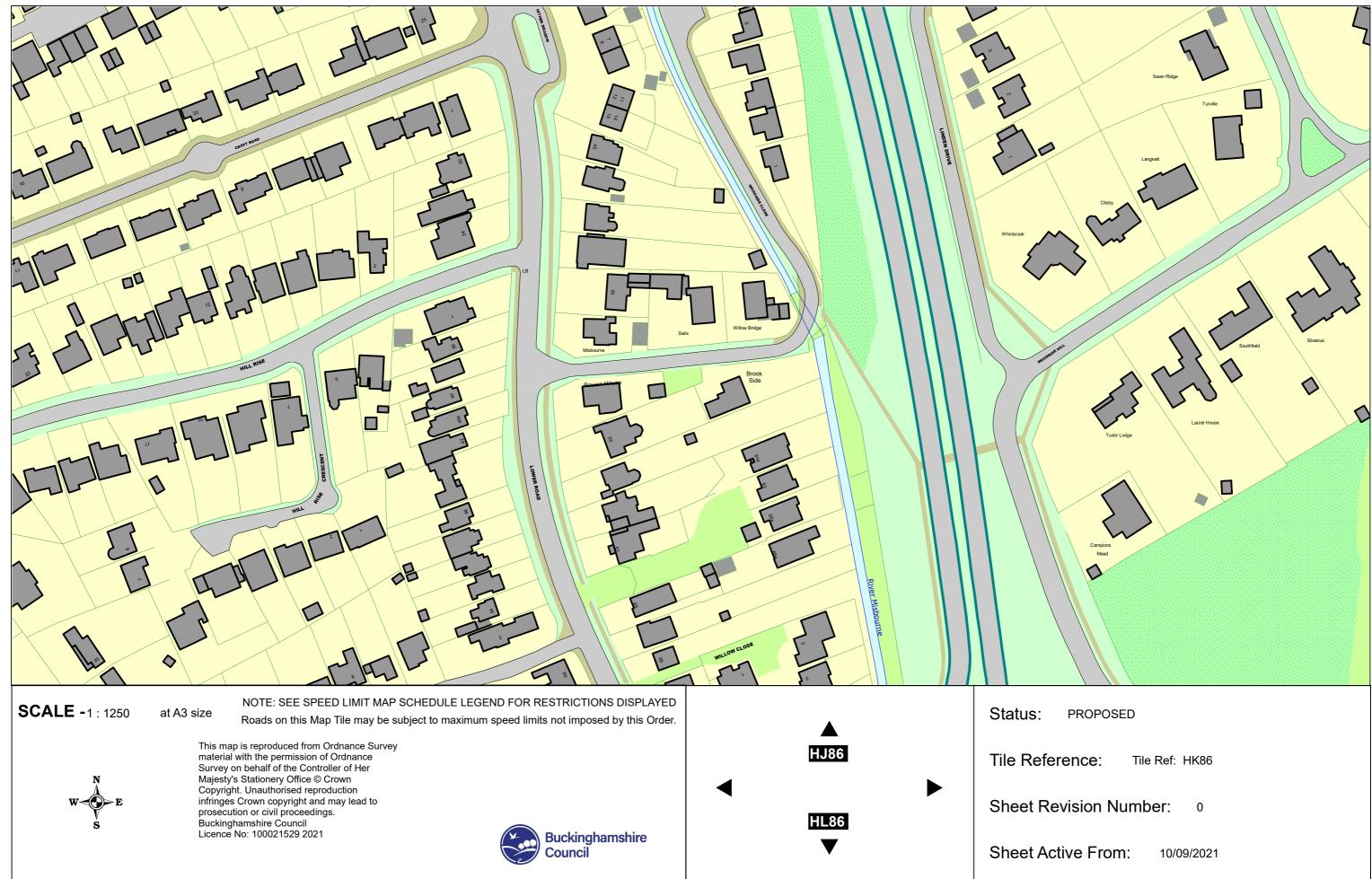
Tile Ref: HH62

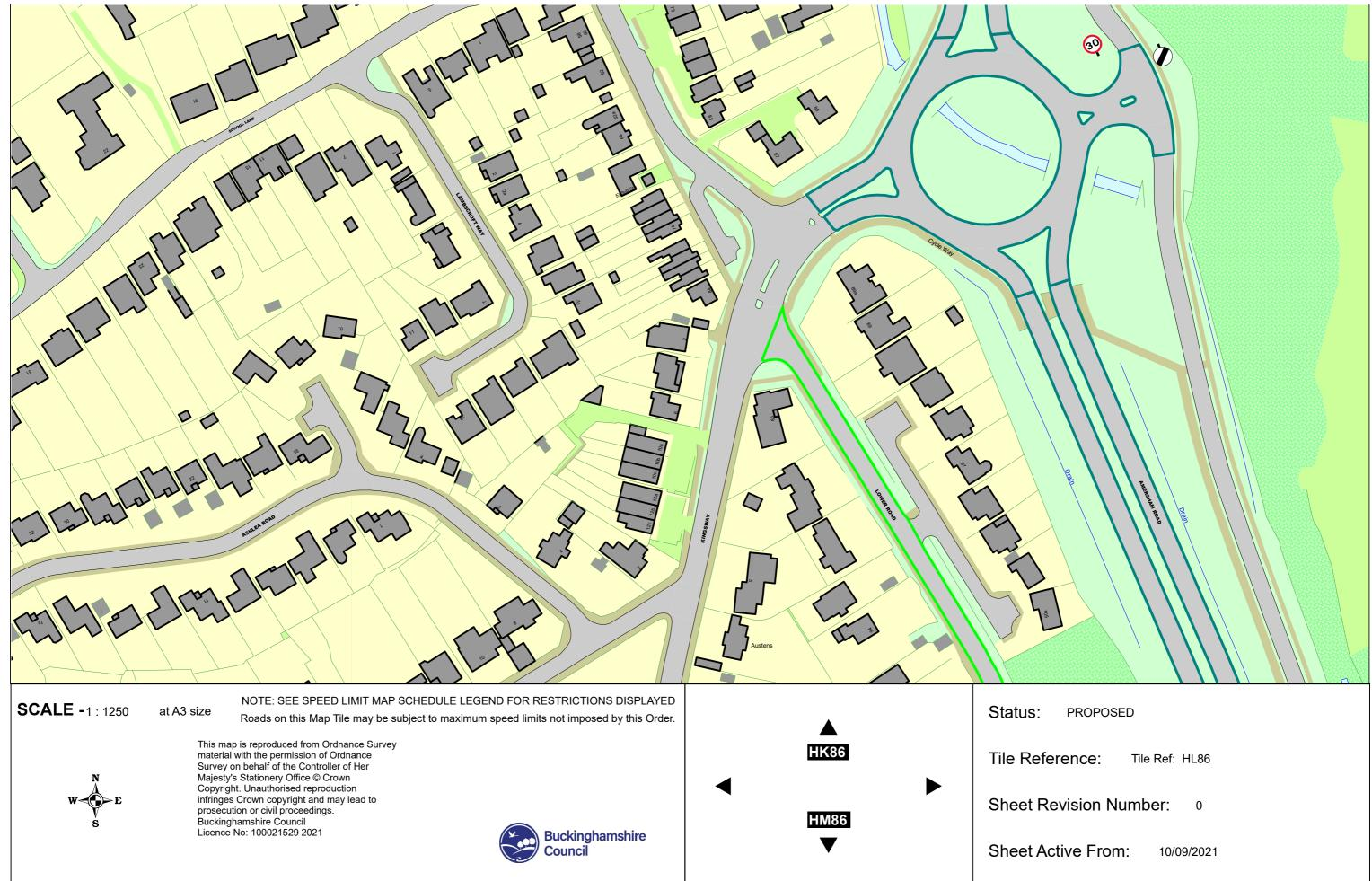
Sheet Revision Number: 0

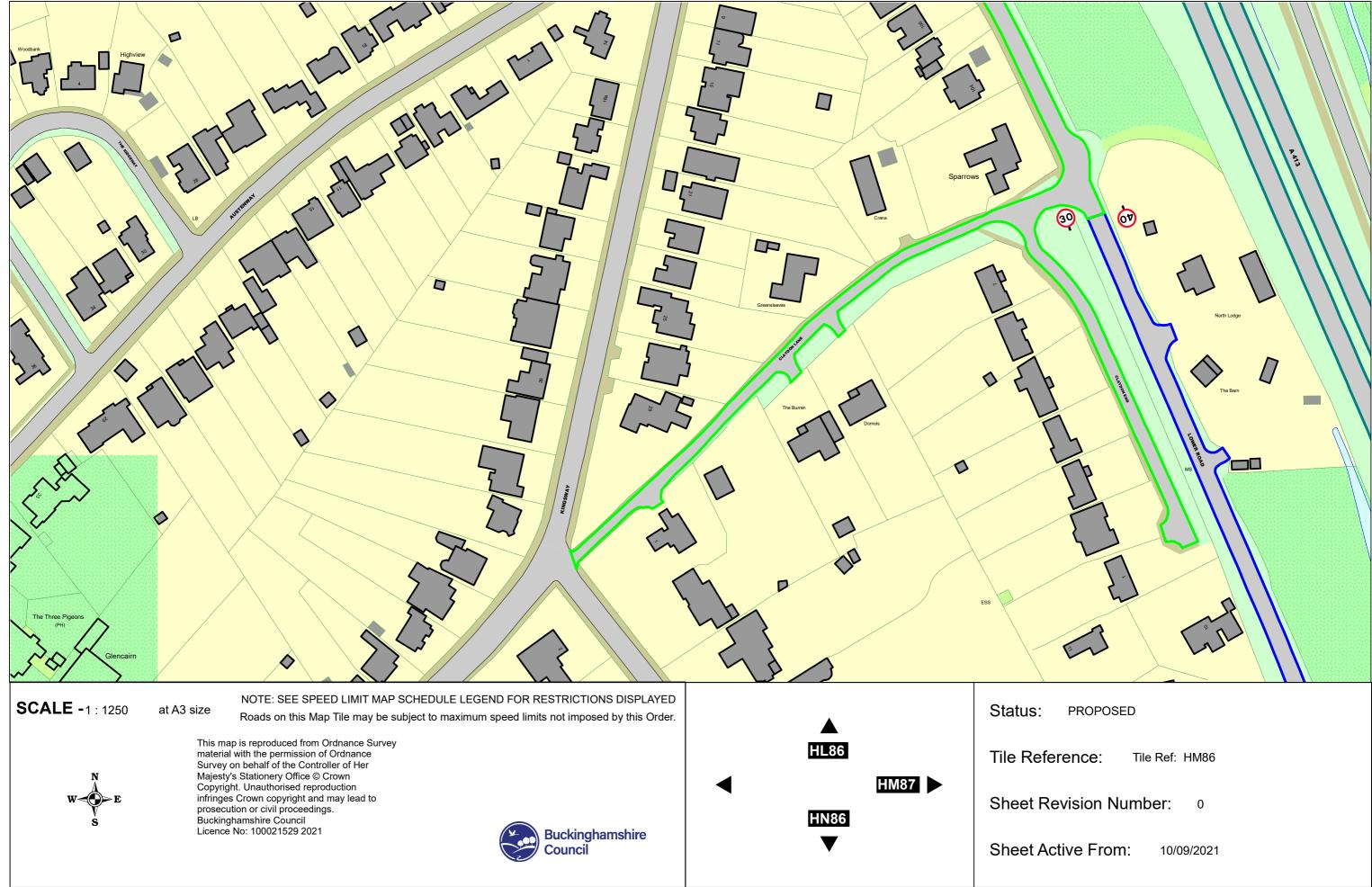
10/09/2021











	97 /	
		adar (um)
SCALE - 1 : 1250 at A3 size NOTE: SEE SPEED LIMIT MAP SCHEDULE LEGEND FOR RESTRICTIONS DISPLAYED Roads on this Map Tile may be subject to maximum speed limits not imposed by this Order.		Status:
This map is reproduced from Ordnance Survey material with the permission of Ordnance Survey on behalf of the Controller of Her N Majesty's Stationery Office © Crown		Tile Refe
N Majesty's Stationery Office © Crown Copyright. Unauthorised reproduction infringes Crown copyright and may lead to prosecution or civil proceedings. Buckinghamshire Council Licence No: 100021529 2021 Email Description	 HM86 HN87 	Sheet R
Licence No: 100021529 2021		Sheet A



erence: Tile Ref: HM87

Revision Number: 0

Active From: 10/09/2021

